





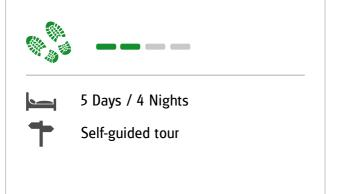
HIKING HOLIDAYS LIECHTENSTEIN COTTAGE VARIANT

Hiking: Liechtenstein

Big little country

While the Alpine Rhine forms the country's border with Switzerland in the west, steep peaks seal off the principality in the east. At first glance, Liechtenstein may seem very miniature, but the small country counts more than 30 mountain peaks, making it a true hiker's paradise.

Along the way, you'll discover sparkling mountain lakes, follow narrow high-altitude trails up to the highest peaks in the country, and visit charming alpine and mountain cabins. The eponymous capital and prince's seat is the starting point of this hiking trip, which promises a surprisingly diverse stay in the midst of a magnificent mountain world.







ITINERARY

day 1

Arrival to Vaduz surroundings | Circular hike on the Liechtenstein trail

Luggage drop-off at the hotel. Directly from the center of Vaduz you hike up to the Prince's Castle and continue on pleasant forest paths with viewing spots to the ruins of the Wildschloss.

You follow the route of the Liechtenstein Trail across mountain meadows and scattered settlements to Triesenberg and return to Vaduz by bus. Today you can also visit the town of Vaduz and its treasures, as well as use your Liechtenstein Adventure Pass!

🕒 approx. 4 h 📖 approx. 10 km 🕿 700 m 🐸 250 m



Vaduz surroundings- Malbun

Today you will hike to the geographical center of Liechtenstein and follow the Via Alpina on dreamlike paths to Alp Sücka. Past the Gänglesee lake you hike up to the idyllic high valley and the mountain village Malbun.

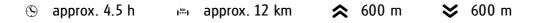
\odot	approx. 4 h		approx. 11 km	~	550 m	💙 450 m
---------	-------------	-------------	---------------	---	-------	---------

day 3

Circular hike to the Schönberg

A wonderful loop on a beautiful panoramic mountain. On the explorer trail you hike on good alpine paths and narrow mountain trails past the rugged rock figures of the Three Capuchins over to the summit cross at 2'100 m!

Here, the view sweeps all the way to Lake Constance and the Swiss Alps. A hiking trail leads you up and down along the mountain flank back to the mountain village of Malbun, where a stroll through the village is worthwhile.





Malbun – Pfälzerhütte

A true classic! The Fürstin- Gina- trail is the Liechtenstein dream tour par excellence. With the cable car you swing comfortably to the Sareiser Joch and hike over the summit ridge to the Augstenberg at over 2300m altitude.

A beautiful mountain path leads further to the Pfälzerhütte of the Liechtensteiner Alpine Club, located right at the Joch. Here a break on the sun terrace surrounded by the highest peaks is very rewarding. Those who still have energy can climb the Dreiländerberg at the border to Austria and Switzerland in the afternoon.

🕓 approx. 4 h 📖 approx. 8 km 🕿 850 m 📚 700 m

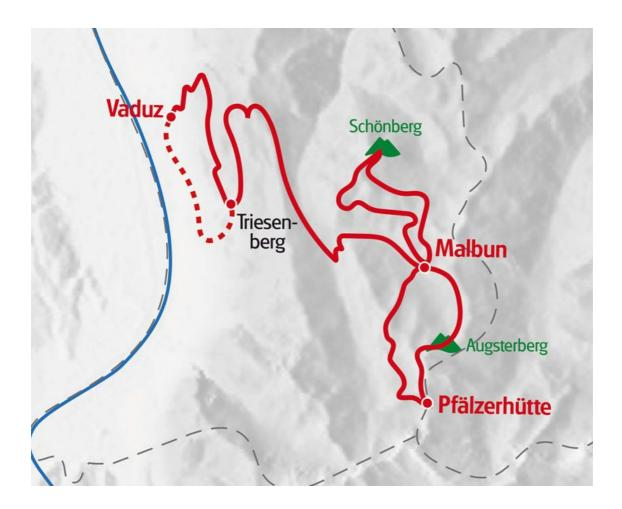


After breakfast in the mountain cabin, you hike through Täli and climb to Tälijoch via high-altitude paths with great views. On the other side, hiking trails lead directly down to Malbun, from where you start your journey home.

S 2 - 2.5 h i i 6 km 🕿 100 m 📚 600 m

TOUR CHARACTER

You should have some hiking experience and good basic physical fitness for this trip. Surefootedness is crucial for the tours on the alpine high trails. There are only a few short, somewhat exposed sections. You can shorten and simplify most of the legs with public transport.



PRICES & DATES

PLACE OF ARRIVAL: VADUZ

	Season 1 14.09.2024 - 29.09.2024 Arrival daily	Season 2 15.06.2024 - 13.09.2024 Arrival daily				
Liechtenstein option cabins, 5 days, LI-LIWBH-05B						
Base price	699	749				
Surcharge single room	165	165				

Category: 3* hotels and inns, 1 x dormitory at the Pfälzerhütte

ADDITIONAL NIGHTS

PLACE OF ARRIVAL: VADUZ

	Season 1 Sep 14, 2024 - Sep 29, 2024 Arrival daily	Season 2 Jun 15, 2024 - Sep 13, 2024 Arrival daily
Vaduz		
Double room p. P.	115	115
Surcharge single room	70	70
Malbun		
Double room p. P.	109-	109
Surcharge single room	35	35

Prices per person in CHF

SERVICES & INFORMATION

Services

Included:

- Accommodation as mentioned incl. breakfast
- 1 x half-board (Pfälzerhütte)
- Luggage transfers (except Pfälzerhütte)
- 1 x cable car Malbun
- Three-day Liechtenstein Adventure Pass with numerous discounts and free admissions
- A subsidy for travel by train
- Carefully elaborated route description
- Travel documents (1x per room)
- Navigation app and GPS data available
- SwitzerlandMobility-Plus subscription for one year
- Service hotline

Note:

- Public transportation rides, cable cars etc. (except if the Liechtenstein Adventure Pass is still valid – in that case it is free of charge)
- Tourist tax, if due, is not included in the original price
- Reservation fee of CHF 20.- per adult (incl. legally required customer money protection)

Information

Arrival/Departure:

- Arrival by public transport to Vaduz surroundings.
- Departure by public transport from Malbun.

Arrival by train:

Leave the car at home! For every bike, biking or hiking tour in Switzerland, you will receive an SBB coupon per participant, which you can use to deduct CHF 10 from the ticket price for traveling by train. The reduction can be obtained in the SBB online store or in the SBB app. On many trips, we use the luggage counters at the stations at the beginning and at the end to hand over the suitcases. You can conveniently combine this right away when you arrive by train. If you are a GA owner, you can provide this information when booking. We will credit you the amount on the invoice. If you don't need the coupon for the trip itself, you can use it during the year. Unfortunately, a retroactive refund is not possible for administrative reasons.

Travel documents

Travel documents "digital"

We reduce the amount of printed documents. You will receive instructions to help you find your way around using the Eurotrek Travel Guide App. We provide you with further information online.

In advance you will receive a small package of documents with the following contents:

- Your travel program
- Luggage tags
- Description of how to use the app
- Any vouchers

The Eurotrek Travel Guide App will help you find your way around. In addition to your digital map, you will find further information about your booked trip. The app is also available offline, simply download the trip in advance.

CONTACT & BOOKING

Do you still have questions about the tour? We are happy to help and look forward to your inquiry.



Book now

