
Eurotrek







HIKING HOLIDAYS TICINOS VALLEYS

Hiking: Ticinos Valleys

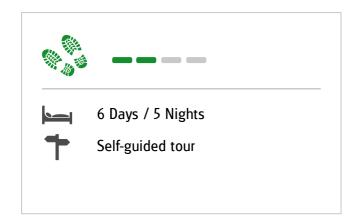
Switzerland's hidden corners

Switzerland's most secluded areas are to be found in the side valleys of Ticino. Time seems to stand still between pointed church towers and stone houses. And while life pulsates just a few kilometres away on Lake Maggiore, one feels as if one has stepped into another world as soon as one arrives here.

In Verzasca Valley, steeply sloping flanks of the valley and countless waterfalls wait for you. Contrast this with the Maggia Valley a little further afield: typical rusticos and turquoise-blue pools are waiting to be discovered. Mule trails characterise the Onsernone

Valley and Centovalli, before a last trail high above Lake Maggiore concludes the tour through Ticino's valleys.





To the online version



ITINERARY

DAY 1

Arrival in Sonogno | «Sentiero Verzasca» Sonogno – Lavertezzo

Luggage drop-off in Locarno and bus ride to Sonogno. Both Sonogno and Lavertezzo with its famous stone arch bridge are worth the trip. The stretch in between is also scenic: you hike through a piece of unspoilt, stone-rich mountain Ticino and stop for refreshments in a typical grotto.

(S) approx. 4 h

ı‱ approx. 14 km

☆ 265 m

≫ 650 m

DAY 2

«Sentiero Verzasca» Lavertezzo - Locarno

The section of the trail between Corippo (listed as a national heritage site) and Mergoscia is spectacular. Along the mountain trail you will come across architectural evidence of the struggle for existence that the farmers waged a hundred years ago. Hike to Minusio and continue by bus to the centre of Locarno.

approx. 6 h

ı‱ı approx. 17 km

☆ 1′040 m

¥ 1′145 m

DAY 3

Locarno - Ponte Brolla

Bus ride to Lodano. At the very beginning you dive into the silence of the small villages of Lodano, Mogheghno and Aurigeno. On relatively flat paths through lush green forests, down in the valley the Maggia river digs deeper and deeper into the rock. Beautiful basins above Ponte Brolla and unique rock formations mark the end of today's hike.

approx. 3.5 h

approx. 13 km

☆ 500 m

★ 610 m

DAY 4

«Via delle Vose» Loco - Intragna

Bus ride to Loco. First a steep descent down to the river Isorno. Then through chestnut woods and past scattered houses and settlements on old mule tracks towards Centovalli. The highest bell tower in Ticino greets from afar in Intragna.

approx. 2 h

ı<u>™</u>ı approx. 6 km

☆ 275 m

℅ 615 m

DAY 5

«Via del Mercato» Intragna - Camedo

For a long time this mule track was the only connection through the Valle Vigezzo to Domodossola. After a long climb you reach the small village of Verdasio. Through the forest of Gaggio to Palazzo Tondù in Lionza, a listed building. Then you pass the Parco dei Mulini above Borgnone and reach the stone houses of Camedo in the upper Centovalli.

approx. 5 h

ı^k approx. 12 km

♦ 950 m

≯ 720 m

DAY 6

Rasa - Ronco sopra Ascona | Departure or extension

Short train ride to Verdasio. By cable car up to the small village of Rasa. Don't start the walk too early, because the typical grotto in this village is a highlight. You leave this sunny terrace and hike through dense, shady forest up to Casone. Wonderful views of Lake Maggiore spice up the descent to Ronco sopra Ascona. Take the bus to Locarno, collect your luggage and departure.

approx. 3.5 h

السام approx. 10 km

☆ 520 m

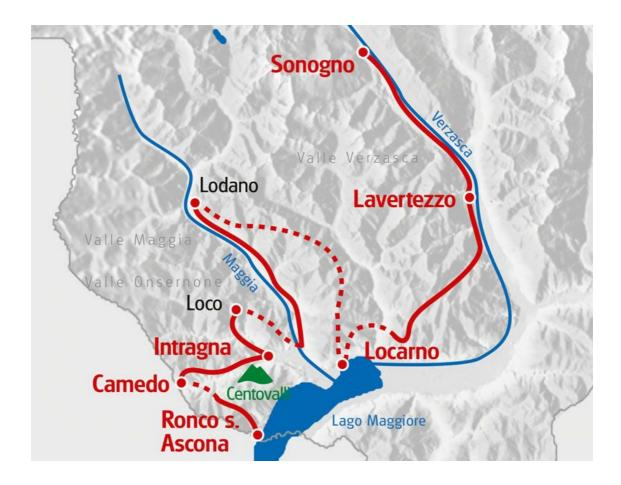
≯ 1′050 m

TOUR CHARACTER

Partly many metres in altitude and long stages. Especially in spring and autumn, paths on north-facing slopes can be slippery. Good physical condition is necessary for the steep climbs.

The Sentiero Verzasca at SwitzerlandMobility

Details about the route



PRICES & DATES

PLACE OF ARRIVAL: SONOGNO

Season 1 Season 2

06.04.2024 - 26.04.2024 | 28.09.2024 - 13.10.2024 | 30.03.2024 - 05.04.2024 | 27.04.2024 - 27.09.2024 |

Season 2

Ticinos Valleys, 6 days, CH-TSWSL-06X				
Base price	1′115	1′199		
Surcharge single room	499	499		

Category: 3*-Hotels & local inns

ADDITIONAL NIGHTS

PLACE OF ARRIVAL: SONOGNO

Season 1

	Apr 6, 2024 - Apr 26, 2024 Sep 28, 2024 - Oct 13, 2024	Mar 30, 2024 - Apr 5, 2024 Apr 27, 2024 - Sep 27, 2024	
Sonogno			
Locarno	79	79	
Surcharge single room	10	10	
Locarno			
Doppelzimmer p.P.	105	105	
Surcharge single room	80	80	
Prices per person in CHF			

SERVICES & INFORMATION

Services

Included:

- 5 overnight stays incl. breakfast
- Daily Luggage transfers
- Costs for luggage pick-up at the station (for direct arrival and departure)
- Subsidy for arrival by train
- Ticino Ticket with numerous inclusive services and discounts
- Carefully elaborated route description
- Detailed travel documents (1x per room)
- Navigation app and GPS data available
- SwitzerlandMobility-Plus subscription for one year
- GPS data available
- Service hotline

Note:

- Bus, train and cable car rides are not included in the tour price (approx. CHF 25.- with half fare ticket)
- Tourist tax, if due, is not included in the price
- Reservation fee of CHF 20.- per adult (incl. legally required customer money protection)

Information

Arrival/Departure:

- Arrival by public transport to Bellinzona. Drop off your luggage at the luggage counter by 10:00 a.m. at the latest.
- Departure by public transport from Locarno.
 Suitcases will be handed over at the luggage counter by 5:00 p.m. at the latest.

Arrival by train:

Leave the car at home! For every bike, biking or hiking tour in Switzerland, you will receive an SBB coupon per participant, which you can use to **deduct CHF 10 from the ticket price** for traveling by train. The reduction can be obtained in the SBB online store or in the SBB app.

On many trips, we use the luggage counters at the stations at the beginning and at the end to hand over the suitcases. You can conveniently combine this right away when you arrive by train. If you are a GA owner, you can provide this information when booking. We will credit you the amount on the invoice. If you don't need the coupon for the trip itself, you can use it during the year. Unfortunately, a retroactive refund is not possible for administrative reasons.

Travel documents

Travel documents "digital"

We reduce the amount of printed documents. You will receive instructions to help you find your way around using the Eurotrek Travel Guide App. We provide you with further information online.

In advance you will receive a small package of documents with the following contents:

- Your travel program
- Luggage tags
- Description of how to use the app
- Any vouchers

The Eurotrek Travel Guide App will help you find your way around. In addition to your digital map, you will find further information about your booked trip. The app is also available offline, simply download the trip in advance.

CONTACT & BOOKING

Do you still have questions about the tour? We are happy to help and look forward to your inquiry.

6	+41 443161000	ROOK HOW
\bowtie	eurotrek@eurotrek.ch	